# Heritage Oak Park

Type of Park: Ownership: Address: Planning Area: Size of Park:

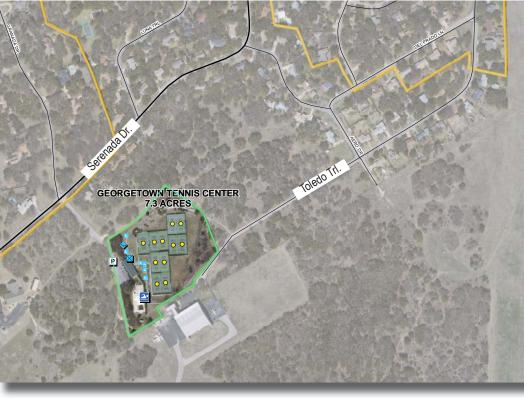
Neighborhood Park City of Georgetown River Park Ln. Northeast Sector 0.27 acres Undeveloped

## **Existing Facilities**

- Undeveloped
- Oak Tree

#### Assessment of Existing Park Facilities:

This park is currently undeveloped and has no existing park facilities.



















CHAPTER 3 - Georgetown's Existing Park Inventory



Georgetown T	ennis Center
Type of Park: Ownership: Address: Planning Area: Size of Park:	Community Park / Special Purpose City of Georgetown 400 Serenada Northwest Sector 7.26 acres Developed
Existing Facilities <ul> <li>1 Playscape</li> <li>11 Tennis Courts</li> <li>Swimming Pool</li> </ul>	

• 1 Large Pavilion • 6 Benches • 1 Bike Rack

Assessment of Existing Park Facilities:

The tennis courts are all in excellent condition. The playscape and swimming pool are both in good condition. The benches and pavilion are in good condition as well. The only facility that is in acceptable to poor condition is the asphalt parking which might need repaving some time in the future.



# Katy Crossing Park

Type of Park: Ownership: Address: Planning Area: Size of Park:

Neighborhood Park City of Georgetown 224 Katy Crossing Northeast Sector 1.12 acres Developed

## **Existing Facilities**

- 1 Playscape
- 2 Swings
- 1 Large Pavilion
- 1 Bench
- 4 Picnic Tables
- Irrigation

Assessment of Existing Park Facilities:

The picnicking facilities in this park are in excellent condition. However the playscape is in acceptable condition. It was damaged last year and has since been repaired. However, the structure is still in adequate condition.









# Katy Crossing Trail Park

Type of Park: Ownership: Address: Planning Area: Size of Park:

**Existing Facilities** • Undeveloped

Assessment of Existing Park Facilities: This park is currently undeveloped and has no existing park facilities.







Linear Park

City of Georgetown River Park Rd. at River Bluff Cir. Northeast Sector 4.24 acres Undeveloped





# Kelley Park

Type of Park: Ownership: Address: Planning Area: Size of Park:

Neighborhood Park City of Georgetown 805 West 17th Southeast Sector 1.22 acres Developed

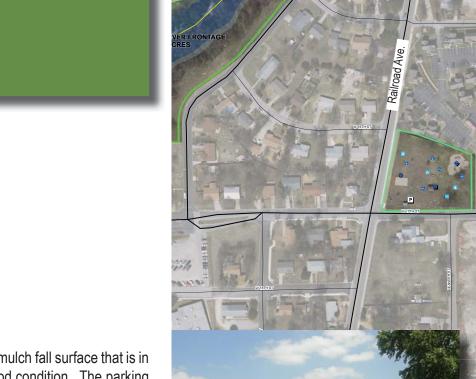
## **Existing Facilities**

- 1 Basketball Court
- 1 Playscape
- 3 BBQ Grills
- 1 Medium Pavilion
- 2 Benches
- 7 Picnic Tables
- 1 Drinking Fountain
- Parking

HALFF

#### Assessment of Existing Park Facilities:

The playscape is in excellent condition with a mulch fall surface that is in good condition. The basketball court is in good condition. The parking is currently acceptable. All the picnicking facilities are in either excellent or good condition.





KELLEY PARK

# Lyndoch Park

Type of Pa Ownershi Address: Planning Size of Pa

**Existing Facilities** Undeveloped



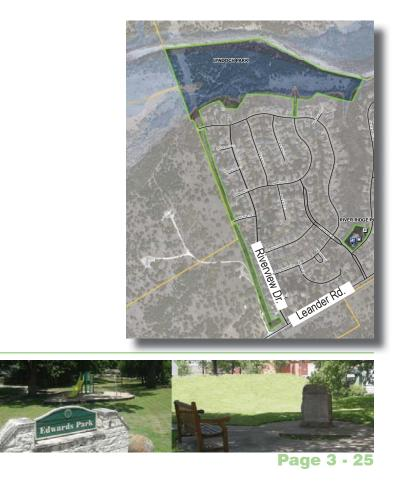
CHAPTER 3 - Georgetown's Existing Park Inventory



ark:	Linear Park	
p:	City of Georgetown	
	River Down Rd.	
Area:	Southwest Sector	
ırk:	36.19 acres Undeveloped	

Assessment of Existing Park Facilities:

This park is currently undeveloped and has no existing park facilities.



GEORGETOWN TEXAS BUILDING A LEGACY WITH OUR PARKS - Georgetown Parks, Recreation and Trails Master Plan

# Madison Oaks Park

Type of Park: Ownership: Address: Planning Area: Size of Park: Neighborhood Park City of Georgetown Madison Oaks Ave. Southeast Sector 4.25 acres Undeveloped

## **Existing Facilities**

- Undeveloped
- 2 Benches

### Assessment of Existing Park Facilities:

The two benches are in good condition.

# **McMaster Athletic Complex**

Type of Park:RegOwnership:CityAddress:101Planning Area:NorSize of Park:46.7

Regional Park / Sports Complex City of Georgetown 101 W. L. Walden Dr. Northeast Sector 46.16 acres Developed

• 1 Large Pavilion

• 19 Benches

Bark Park

• Parking

• Irrigation

• 1 Picnic Table

• 2 Medium Pavilions

• 2 Drinking Fountains

Restroom Building

## **Existing Facilities**

- 1 Playscape
- 2 Soccer Fields
- 4 Softball Fields
- 1 Football Field / Soccer Field
- 1 Multi-purpose Court
- 4 Volleyball Courts
- 1 Horseshoe Pit
- 1 In-line Hockey Court
- 3 BBQ Grills

Assessment of Existing Park Facilities:

The major athletic fields are in excellent condition including softball, soccer, football, and the sand volleyball courts. The multi-purpose court is in good condition. All picnicking facilities are in either excellent or good condition. The Bark Park is in excellent condition, and the asphalt parking lot is currently in good condition.





VEW PARK

6.0

# 

Page 3 - 26





# Meadows of Georgetown Park

Type of Park: Ownership: Address: Planning Area: Size of Park:

Neighborhood Park City of Georgetown 321 Meadows Dr. Southeast Sector 2.12 acres Developed

#### **Existing Facilities**

- Hike and Bike Trail
- 2 Backstops
- 1 Playscape
- 1 Swing
- 1 Medium Pavilion
- 6 Benches
- 5 Picnic Tables
- 1 Bike Rack
- Irrigation

Assessment of Existing Park Facilities:

backstops are in good condition. The playscape is in excellent condition with a gravel fall surface.

# **Newland Park Terra Vista**

Type of Park: Community Park City of Georgetown Ownership: Address: Clearview Dr. Southeast Sector Planning Area: 26.82 acres Undeveloped Size of Park:

# **Existing Facilities**

• Undeveloped

#### Assessment of Existing Park Facilities:

This park is currently undeveloped and has no existing park facilities.

Type of Par **Ownership** Address: Planning A Size of Park

**Existing Facilities** Undeveloped

All picnicking facilities are in either good or excellent condition. Both











CHAPTER 3 - Georgetown's Existing Park Inventory



# **Northwest Blvd. Park**

k:	Neighborhood Park
:	City of Georgetown
	Northwest Blvd. at Hedgewood Dr.
rea:	Northwest Sector
k:	6.29 acres Undeveloped

Assessment of Existing Park Facilities:

This park is currently undeveloped and has no existing park facilities.



# Georgetown BUILDING A LEGACY WITH OUR PARKS - Georgetown Parks, Recreation and Trails Master Plan

HAT Y

# **Old Town Park**

Type of Park: Ownership: Address: Planning Area: Size of Park:


Neighborhood Park City of Georgetown 1260 S. Austin Ave. Southeast Sector 1.97 acres Developed

#### **Existing Facilities**

- 1 Playscape
- 4 Swings
- 1 Volleyball Court
- 2 BBQ Grills
- 2 Benches
- 3 Picnic Tables
- 1 Drinking Fountain
- Parking

## Assessment of Existing Park Facilities:

The benches are in acceptable condition and the picnic tables are in good condition. The sand volleyball court is currently in acceptable condition and the playscape is in good condition.





**Old Town Park** 

# **Pecan Branch Park**

Type of Par Ownership Address: Planning A Size of Park

# **Existing Facilities**

- Undeveloped

Assessment of Existing Park Facilities: This park is currently undeveloped and has no existing park facilities.

k:	Community Park
:	City of Georgetown
	FM 971
rea:	Northeast Sector
<:	45.54 acres Undeveloped

• Treatment Plant facility



# **Pecan Branch Linear Greenbelt**

Type of Park: Ownership: Address: Planning Area: Size of Park:

Linear Park City of Georgetown FM 971 at ETJ Limits Northeast Sector 11.79 acres Undeveloped

## **Existing Facilities**

Undeveloped

Assessment of Existing Park Facilities:

This park is currently undeveloped and has no existing park facilities.

# **Pickett Trail**

Type of Park: Linear Park Ownership: City of Georgetown Address: Scenic Dr. Northeast Sector Planning Area: 7.34 acres Undeveloped Size of Park:

**Existing Facilities** 

• Rustic Hike and Bike Trail

#### Assessment of Existing Park Facilities:

The trail is meant to be rustic and natural. Little improvement should be done to the hike and bike trail.

# Pinnacle Park

Type of Par **Ownership** Address: Planning A Size of Park

**Existing Facilities** • 1 Basketball Court • 1 Playscape • 2 Picnic Tables • 2 BBQ Grills • 2 Benches • 9 Hole Disc Golf Course











CHAPTER 3 - Georgetown's Existing Park Inventory



·k:	Neighborhood Park
•	City of Georgetown
	Green Slope Ln. at Avalanche A
rea:	Southeast Sector
k:	10.15 acres Developed

Assessment of Existing Park Facilities:

The park facilities were added to this park in late summer 2008. All park facilities are in excellent condition.

## BUILDING A LEGACY WITH OUR PARKS - Georgetown Parks, Recreation and Trails Master Plan GEORGETOWN TFXAS

# **Raintree Park**

Type of Park: Ownership: Address: Planning Area: Size of Park:

Neighborhood Park City of Georgetown 302 Raintree Dr. Southeast Sector 0.20 acres Developed

### **Existing Facilities**

- 1 Playscape
- 1 Bench

Assessment of Existing Park Facilities:

The playscape is in excellent condition with a mulch fall surface. The bench is also in excellent condition. Because of the small park size, there is little room for additional facilities.

# **River Chase Park**

Type of Park: Neighborhood Park City of Georgetown Ownership: Address: CR 265 at River Chase Blvd. Southwest Sector Planning Area: 1.05 acres Undeveloped Size of Park:

# **Existing Facilities**

Undeveloped

#### Assessment of Existing Park Facilities:

This park is undeveloped and currently has no park facilities.

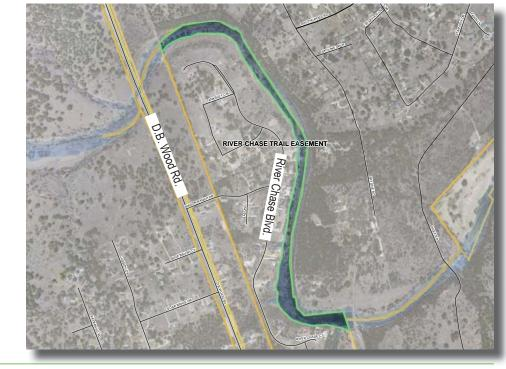
#### **River Chase Trail Easement** Type of Park: Linear Park City of Georgetown Ownership: River Chase Blvd. Southwest Sector Planning Area: 17.09 acres Undeveloped Size of Park:

Address:

**Existing Facilities** • Hike and Bike Trail









Page 3 - 30

Assessment of Existing Park Facilities:

Other than the trail which is in good condition, this park is undeveloped and has no park facilities.

# **River Ridge Park**

Type of Park: Ownership: Address: Planning Area: Size of Park:

Neighborhood Park City of Georgetown S. Ridge Cir. at River Ridge Ln. Southwest Sector 1.38 acres Developed

#### **Existing Facilities**

- 1 Playscape
- 1 Tire Swing
- Swimming Pool
- 1 Medium Pavilion
- 2 Benches
- Restroom Building
- Parking



#### Assessment of Existing Park Facilities:

The pavilion and benches are in good condition. The swimming pool is in excellent condition. The parking lot is made of asphalt and is in good condition. The playscape is in excellent condition with a mulch fall surface.

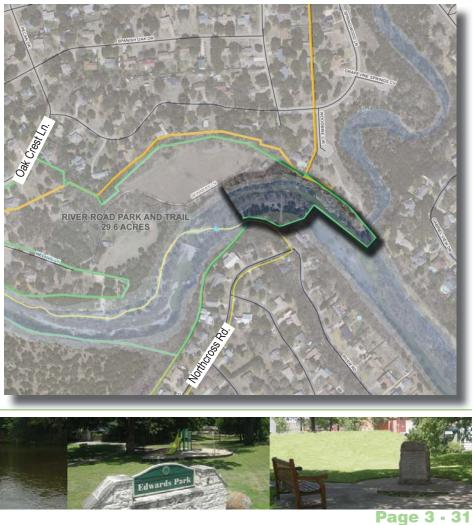




Type of Parl Ownership: Address: **Planning Ar** Size of Park

# **Existing Facilities**

- 1 Bench
- 1 Bike Rack









CHAPTER 3 - Georgetown's Existing Park Inventory

nity Park

Ln. est Sector

eorgetown

es Developed



# **River Road Park and Trail**

k:	Commur
	City of G
	Skinners
ea:	Southwe
	7.00 acr

• Hike and Bike Trail

Assessment of Existing Park Facilities:

The bench and bike rack are in good condition. The hike and bike trail is in good condition.

GEORGET BUILDING A LEGACY WITH OUR PARKS - Georgetown Parks, Recreation and Trails Master Plan

# **Rivery Park and Trail**

Type of Park: Ownership: Address: Planning Area: Size of Park:

Community Park City of Georgetown 1448 Rivery blvd. Southwest Sector 63.00 acres Developed

#### **Existing Facilities**

- Hike and Bike Trail
- 1 Playscape
- Exercise Stations
- 18 Hole Disc Golf Course
- 2 BBQ Grills
- 1 Large Pavilion
- 16 Benches
- 3 Picnic Tables
- 1 Bike Rack
- 4 Drinking Fountains
- 911 Call Box
- Restroom Building
- Teaching Area
- Parking
- Irrigation

## Assessment of Existing Park Facilities:

All picnicking facilities are in either good or excellent condition. The trail is in good condition. The playscape is in excellent condition with a mulch fall surface. Exercise stations are in excellent condition as well.







A TAXABLE AND A DATA SHE











# HALFF

Page 3 · 32

# San Gabriel River Frontage

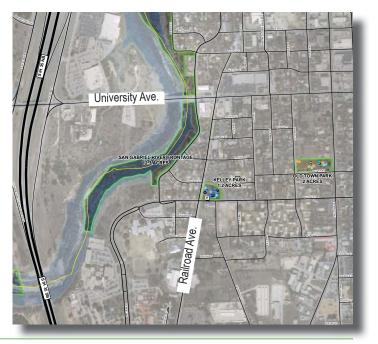
Type of Park: Ownership: Planning Area: Size of Park:

Address:

Linear Park / Open Space City of Georgetown Scenic Dr. at W. 15th Street Southeast Sector 12.33 acres Undeveloped

**Existing Facilities** • Hike and Bike Trail • 911 Call Box

Assessment of Existing Park Facilities: The hike and bike trail is in excellent condition.





## CHAPTER 3 - Georgetown's Existing Park Inventory

# San Gabriel Park

Type of Park: Ownership: Address: Planning Area: Size of Park:

Regional Park City of Georgetown 445 E. Morrow Northeast Sector 177.95 acres Developed

#### **Existing Facilities**

- Hike and Bike Trail
- 1 Basketball Court
- 5 Playscapes
- 2 Swing Sets
- 6 Soccer Fields
- 11 Baseball Fields
- 2 Volleyball Courts
- Exercise Stations
- 18 Hole Disc Golf Course
- 18 BBQ Grills
- Skate park
- Safe Place
- 3 Large Pavilions

- 9 Medium Pavilions

- 44 Picnic Tables

- Aquatic Center and Outdoor Sprayground
- Football Field
- PARD Office
- Parking

### Assessment of Existing Park Facilities:

Many of the picnicking facilities are in acceptable or poor condition. Upgraded picnicking facilities are needed. The sand volleyball courts are in acceptable condition. The baseball fields range from excellent condition to acceptable condition and the configuration of the fields is not efficient. The soccer fields also range from excellent to acceptable in condition. The rodeo and show barn facilities are older and the long term plan is to relocate these facilities to another site not on parkland. The existing football stadium is expected to be decommissioned and the area converted into a performance venue. The banks of the river need to be stabilized. Additional and improved parking is needed around the athletic fields and the Community Center.













- 9 Small Pavilions • 27 Benches
- 9 Drinking Fountains
- 3 Restroom Buildings
- Recreation Center with Indoor
- Community Center









Page 3 - 33

BUILDING A LEGACY WITH OUR PARKS - Georgetown Parks, Recreation and Trails Master Plan GEORGETOWN TEXAS

# San Gabriel Village Open Space

Type of Park: Ownership: Address: Planning Area: Size of Park:

Open Space Park City of Georgetown I-35 at San Gabriel Village Blvd. Northeast Sector 6.48 acres Undeveloped

#### **Existing Facilities**

- Hike and Bike Trail
- 4 Benches
- 1 Drinking Fountain

Assessment of Existing Park Facilities:

The benches and drinking fountain are in good condition.

# San Jose Park

Neighborhood Park Type of Park: City of Georgetown Ownership: Address: 1707 San Jose Southeast Sector Planning Area: Size of Park: 2.13 acres Developed

## **Existing Facilities**

- 1 Basketball Court
- 1 Playscape
- 1 Swing Set
- 1 Backstop
- 3 BBQ Grills
- 1 Medium Pavilion

#### Assessment of Existing Park Facilities:

The backstop is in acceptable condition, as are the restrooms. The picnic tables, benches, and BBQ grills are in either excellent or good condition. The small pavilion is in acceptable condition. Both playscapes are in good condition.

• 1 Small Pavilion

• 6 Picnic Tables

• 1 Drinking Fountain Restroom Building

• 2 Benches















# Shadow Canyon Linear Park

Type of Park: Ownership: Address: Planning Area: Size of Park:

Linear Park City of Georgetown Pickett Trail at Weir Ranch Rd. Southwest Sector 17.04 acres Undeveloped

## **Existing Facilities**

• Undeveloped

Assessment of Existing Park Facilities:

This park is currently undeveloped and has no existing park facilities.

# Summer Crest Park

Neighborhood Park Type of Park: City of Georgetown Ownership: Address: 1201 Ashberry Tr. Southeast Sector Planning Area: 1.59 acres Developed Size of Park:

#### **Existing Facilities**

- 1 Playscape
- Swing Set
- Swimming Pool (Private HOA Pool)
- 2 Benches
- 1 Bike Rack

#### Assessment of Existing Park Facilities:

The metal benches in this park are in good condition. The playscape is in excellent condition with a mulch fall surface that is in good condition. The bike rack is also in excellent condition.

















Georgetown Parks, Recreation and Trails Master Plan

# Summer Green Park

Type of Park:
Ownership:
Address:
Planning Area:
Size of Park:

Neighborhood Park City of Georgetown Greenside Lane at Summers Green Northwest Sector 1.33 acres Developed

#### **Existing Facilities**

• 4 Benches

Assessment of Existing Park Facilities:

The wood benches are in acceptable condition.

# **University Park**

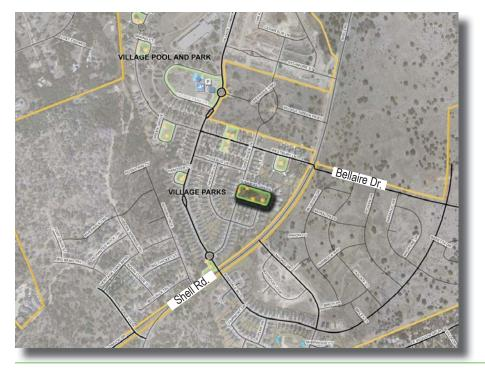
Type of Park:	Neighborhood Park
Ownership:	City of Georgetown
Address:	2510 University Park Dr.
Planning Area:	Southeast Sector
Size of Park:	3.63 acres Developed & 1.26 acres Undevelope

# Existing Facilities

- Hike and Bike Trail
- 1 Playscape
- 2 Swings
- 2 Picnic Tables
- 1 Medium Pavilion
- Irrigation

# Assessment of Existing Park Facilities:

The facilities in this park are all in excellent condition, and the playscape has a mulch fall surface which is in good condition.









# Smith Branch Trail

Type of Park: Ownership: Address: Planning Area: Size of Park:

Linear Park City of Georgetown Southwestern Blvd. Southeast Sector 29.52 acres Undeveloped

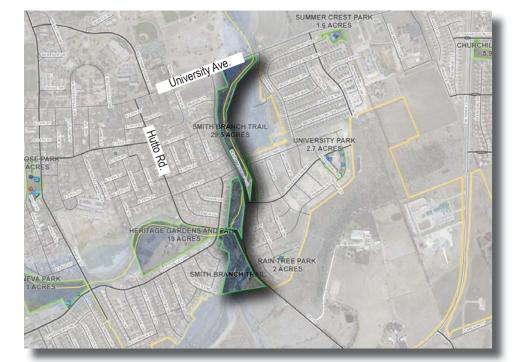
#### **Existing Facilities**

HALFF

• Hike and Bike Trail

### Assessment of Existing Park Facilities:

This park is currently undeveloped and has no existing park facilities.



# **VFW Park**

Type of Park: Ownership: Address: Planning Area: Size of Park:

Community Park City of Georgetown

110 N. College

Northeast Sector

19.07 acres Developed

1 Medium Pavilion

• 1 Small Pavilion

• 4 Picnic Tables

• 2 Drinking Fountains

Restroom / Concession Building

• 3 Benches

• Parking


#### **Existing Facilities**

- Hike and Bike Trail
- 1 Playscape
- 1 Swing Set
- 1 Practice Soccer Field
- 3 Softball Fields
- 1 Multi-purpose Court • 2 BBQ Grills

## Assessment of Existing Park Facilities:

The two softball fields along 2nd Street are in good condition. The softball field along College Street is in acceptable condition at this time. The soccer field however needs immediate improvement. Picnicking facilities are either in good or excellent condition except the ones located closest to the playscape. The BBQ Grill closet to the playscape needs improvement and the picnic table closest to the playscape is in acceptable condition. The playscape is in excellent condition.









Page 3 - 37



# Villages of Berry Creek

Type of Park: Ownership: Address: Planning Area: Size of Park:

Neighborhood Park City of Georgetown Airport Rd. at Briarcrest Dr. Northwest Sector 35.16 acres Undeveloped

## **Existing Facilities**

Undeveloped

Assessment of Existing Park Facilities:

This park is currently undeveloped and has no existing park facilities.



# Village Pool and Park

Type of Park: Ownership: Address: Planning Area: Size of Park:

Neighborhood Park City of Georgetown 370 Village Commons Blvd. Northwest Sector 4.99 acres Developed

# **Existing Facilities**

- Hike and Bike Trail
- 1 Playscape
- Swimming Pool
- 3 BBQ Grills
- 1 Gazebo (in roundabout, not city-owned)
- 3 Benches

Assessment of Existing Park Facilities: The swimming pool is in excellent condition, along with the gazebo located in the roundabout. The playscape is in excellent condition with a mulch fall surface. The wood benches are all in good condition as is the parking lot. The one facility that needs to be monitored is the BBQ Grills. They are currently in an acceptable condition.













Page 3 - 38

# Williams Drive Pool and Park

Type of Park: Ownership: Address: Planning Area: Size of Park:

Neighborhood Park City of Georgetown 3201 Williams Dr. Northwest Sector 2.03 acres Developed

#### **Existing Facilities**

- 2 Basketball Courts
- Swimming Pool
- 8 Benches
- 7 Picnic Tables
- 2 Bike Racks
- Restroom Building
- Parking

#### Assessment of Existing Park Facilities:

The basketball courts both need improvement. The benches and picnic tables are in either good or excellent condition. The swimming pool is in acceptable condition, however it is one of the pools that is recommended to be converted into a sprayground water feature.

Williams Dr. Pool



AMS DRIVE POOL AND PARE 2 ACRES

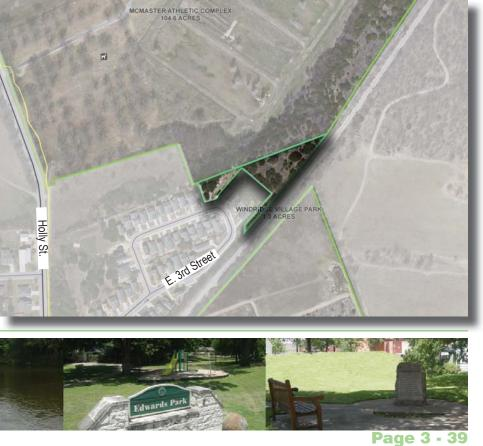




Type of Park: Ownership: Address: Planning Area: Size of Park:

#### **Existing Facilities**

- 1 Playscape
- 1 Bench
- 1 Picnic





CHAPTER 3 - Georgetown's Existing Park Inventory



# Windridge Village

Neighborhood Park City of Georgetown 1302 E. 3rd Street Northeast Sector 1.35 acres Developed

Assessment of Existing Park Facilities: All facilities are in good condition. GEORGETOWN TEXAS BUILDING A LEGACY WITH OUR PARKS - Georgetown Parks, Recreation and Trails Master Plan

# Wolf Ranch Park

Type of Park: Ownership: Address: Planning Area: Size of Park: Community Park City of Georgetown San Gabriel Overlook Southwest Sector 17.68 acres Undeveloped

## **Existing Facilities**

• Undeveloped

Assessment of Existing Park Facilities:

This park is currently undeveloped and has no existing park facilities.

# Woodlake

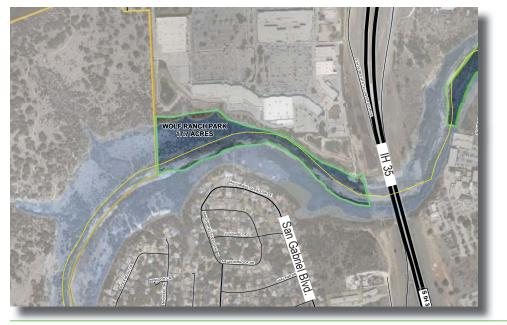
Type of Park:Neighborhood ParkOwnership:City of GeorgetownAddress:249 WildwoodPlanning Area:Southwest SectorSize of Park:1.12 acres Developed

# **Existing Facilities**

- Hike and Bike Trail
- 1 Playscape
- 2 Swings
- 1 Small Pavilion
- 5 Benches
- 2 Picnic Tables
- Irrigation

Assessment of Existing Park Facilities:

The swings and playscape are in good condition however the fall surface needs improvement. The picnicking facilities are in good condition.

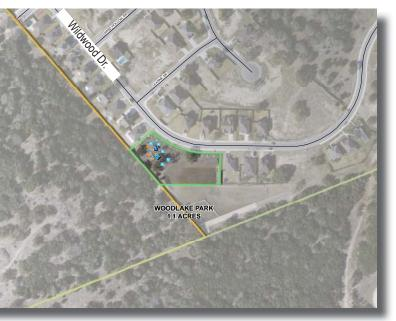
















# CHAPTER 3 - Georgetown's Existing Park Inventory

# **Berry Springs Park**

Type of Park: Ownership: Address: Planning Area: Size of Park:

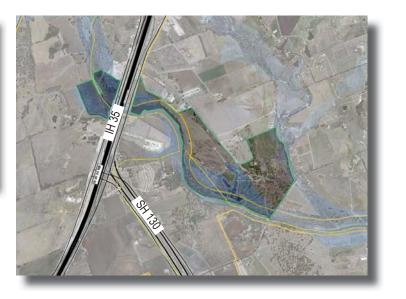
Regional Park Williamson County C.R. 152 Northeast Sector 256.38 acres Developed

#### **Existing Facilities**

- Hike and Bike Trail
- Camping Facilities
- Fishing Ponds
- 1 Playscape
- Pavilions
- 2 Benches

Assessment of Existing Park Facilities:

The picnicking and camping facilities are in good condition. The playscape is in good condition as well.







# Cedar Breaks

Type of Park: Ownership: Address: Planning Area: Size of Park:

Regional Park US Army Corps of Engineers DB Wood Rd. at Booty's Crossing Rd. Southwest Sector 191.48 acres Developed

#### **Existing Facilities**

- Hike and Bike Trail
- 41 Medium Pavilions
- 64 Picnic Tables
- 64 BBQ Grills
- Parking
- Restroom Building
- Swimming at Lake Georgetown
- RV Camping

Assessment of Existing Park Facilities: The picnic facilities are in good condition as are the RV Camping facilities. The restrooms and parking are in good condition as well.

















BUILDING A LEGACY WITH OUR PARKS - Georgetown Parks, Recreation and Trails Master Plan GEORGETOWN TEXAS

# Jim Hogg

Regional Park US Army Corpos of Engineers Jim Hogg Rd. Southwest Sector 222.72 acres Developed

#### **Existing Facilities**

- Hike and Bike Trail
- 148 Picnic Tables
- 148 BBQ Grills
- Parking
- Restroom facility
- Swimming in Lake Georgetown

#### Assessment of Existing Park Facilities:

The picnic facilities are in good condition however most of the day use picnic facilities are located far from the lake.







Type of Parl Ownership: Address: Planning Ar Size of Park

# **Existing Facilities**

- Hike and Bike Trail
- Pavilion
- Parking





k:	Regional Park	
	US Army Corps of Engineers	
	Goodwater Trail at Lake Overlook Rd.	
ea:	Southwest Sector	
(:	92.84 acres Developed	

Restroom facility

Assessment of Existing Park Facilities:

Parts of the hike and bike trail in this park is every primitive. This is one area where the hike and bike trail should be enhanced and improved. The restroom facility is in excellent condition as is the pavilion. Parking is very limited however it is in good condition.

# Russell Park

Type of Park: Ownership: Address: Planning Area: Size of Park:

Regional Park US Army Corps of Engineers C.R. 262 Southwest Sector 231.20 acres Developed

#### **Existing Facilities**

- Hike and Bike Trail
- 48 Medium Pavilions
- Beach Swimming at Lake Georgetown
- Parking
- Restroom Building

#### Assessment of Existing Park Facilities:

The day use picnic facilities and the restroom are in excellent condition. The beach swimming area is in good condition and provides a unique area for water recreation.



Type of Parl Ownership: Address: Planning Ar Size of Park

**Existing Facilities** Undeveloped







CHAPTER 3 - Georgetown's Existing Park Inventory



# Shadow Canyon Preserve

k:	Master Planned Community Park
	Privately Owned
	Shadow Canyon Dr. at Malabar Dr.
rea:	Southwest Sector
<b>C</b> .	68.10 acres Undeveloped

Assessment of Existing Park Facilities: This park is currently undeveloped and has no existing park facilities. Georgetown BUILDING A LEGACY WITH OUR PARKS - Georgetown Parks, Recreation and Trails Master Plan

# **Texas Tradition Park**

Type of Park: Ownership: Address: Planning Area: Size of Park:

Neighborhood Park Privately Owned Sabine Dr. at Turtle Bend Southwest Sector 0.43 acres Developed

**Existing Facilities** 

• 2 Benches

Assessment of Existing Park Facilities: Both benches are in good condition.

# Village Parks

Type of Park: Ownership: Address: Planning Area: Size of Park:

Neighborhood Park The Village PUD Westberuy Ln. Northwest Sector 4.41 acres Developed

# **Existing Facilities**

• 9 Park Sites

• 20 Benches

### Assessment of Existing Park Facilities:

All benches are made of wood and are in acceptable condition.









